

New Series Volume 15, Issue 1

ISSN 0048-1742

January/February 2010



Parks Canada archaeologists at work, YMCA Camp Kitchikewana, Georgian Bay Islands National Park. Photo by Parks Canada

OAS News

- 3 President's message
- 4 Notes and News
- 14 2010 Archaeological Field Schools

Articles

- **5** Anishinaabemowin: Traditional Language in the Naming of Archaeological Sites
- **11** Exciting New C¹⁴ Dates from Camp Kitchikewana,
- 13 A Dutch Clay Smoking Pipe from Camp Kitchikewana

Visit us on the Web at www.ontarioarchaeology.on.ca

Ontario Archaeological Society

BOARD OF DIRECTORS

President

Neal Ferris nferris@uwo.ca

Past President

Jean-Luc Pilon jlucpilon@hotmail.com

Secretary/Treasurer

Jim Keron (519) 285-2379 jrkeron@yahoo.com

Director of Chapter Services

Steven Timmerman (519) 875-1072 marsh birds@yahoo.ca

Director of Heritage Advocacy

Morgan Tamplin mtamplin@trentu.ca

Director of Membership Services

Alistair Jolly alistairjolly@hotmail.com

Director of Education

Ryan Primrose ryanprimrose@hotmail.com

Director of Student Services

Jennifer Birch birchja@mcmaster.ca

Director of Communications

Carole Stimmell (416) 698-1164 Ext. 23 (w) editor@beachmetro.com

Executive Director

Lorie Harris PO Box 62066 Victoria Terrace Post Office Toronto, Ontario M4A 2W1 Phone/fax: (416) 406-5959

APPOINTMENTS

Editor, Ontario Archaeology

Andrew Stewart andrew.stewart@bellnet.ca

Editor, Arch Notes

Sheryl Smith (sheryl.smith@pc.gc.ca)
Carole Stimmell (editor@beachmetro.com)

Editor, Website

Jean-Luc Pilon

First Nations Liaison

Jean-Luc Pilon (OAS, Museum of Civilization)

Moderator – Ontario Archaeological Society Listserve (OAS-L) http://tech.groups.yahoo.com/group/OAS-L/

Vito Vaccarelli

The Ontario Archaeological Society gratefully acknowledges funding from the Ministry of Culture through the Provincial Heritage Organization Operating Grant Program.

PRESIDENT'S MESSAGE

ld habits are hard to break. Take for example this message. Having come to rely on the OAS president's message, in the form of Jean-Luc's often insightful, personal take on archaeology in Ontario and in the world, I certainly was happily awaiting his latest offering for the first Arch Notes of the second decade of the 21st century - until it dawned on me that, as of January, Jean-Luc had become the past-president of the OAS, and I had rather cautiously agreed to serve as president. Meaning the missives were now part of my assignment!

So I offer this brief, hurried communiqué, in lieu of a more substantive introduction. That, no doubt, will arise in the newsletters ahead, for I am sympathetic to the approach Jean-Luc adopted and so I will strive, in however a lesser capacity, to carry on that tradition.

In the interim, however, let me say that I have always been very impressed, both as a long standing OAS member and in my current role on the Board and past role on an OAS Chapter executive, with the commitment and effort the people on the Board, the Executive Director, publication editors, and Chapter executives all put in to making the OAS work for all members and users of this organisation's output and activities. I

am honoured and more than a little anxious to now be serving as president, and I hope I can help contribute to the ongoing success of the Society.

And there is plenty to keep us busy. We appear, as always and as a community, to be going through major changes in practice and indeed in even thinking about what it means to be doing archaeology in Ontario today. This coming year is set to continue that trend, with perhaps the formal adoption of changed standards of practice for commercial archaeology (which so dominates practice), as well as the greater integration of First Nations and Aboriginal communities into the basic activity and day to day decision-making of that practice. The implications of these changes, of course, are not the exclusive domain of commercial practice, but will affect us all. And critically these changes require all of us, both archaeologists (academic, avocational, consultant, student), as well as others in Ontario society today that value, interact with or learn from the province's archaeological heritage, to work together and recognise our commonalities, as well as accommodate our distinct differences.

I strongly feel, as I know many of you do, too, that the OAS will be absolutely essential as the integrative force in the province to help recognise need, lead discussion, mediate difference and identify action, as we all negotiate the changed and changing world of Ontario archaeology.

But with one eye on that big picture, a lot of the day to day of the Board and Executive Director consists of striving to streamline and enhance member services, as we grapple with meshing 20th century databases, technologies and conventions, with members reasonable expectations of 21st century access to those services! Jean-Luc, along with Luke Dalla Bona and others, have been instrumental in helping the OAS move here, but clearly we have more work to do on our administrative 'back end', and will continue to pre-occupy time at our Board meetings.

So lots to do! And no doubt I envision one of my jobs will be to knock on doors to ask some of you to help out the OAS with one initiative or another. I do hope you will jump at the opportunity, or better yet come forward with particular initiatives you would like to tackle on behalf of your fellow members! This I hope, since I've yet to take the course offered to OAS presidents – Arm-Twisting 101.

Until next time,

Neal Ferris President

A PETERBOROUGH CHAPTER OF THE OAS?

In January 2010, I spoke as the new OAS Director of Heritage Advocacy, at a meeting of the Peterborough Historical Society, to announce the intention of forming a Peterborough Chapter of the OAS. When I asked how many present were already in the OAS, only one person raised her hand – Martha Kidd – a founding member of the OAS! With no chapters between Toronto and Ottawa, Peterborough would serve the broader region of east central Ontario and would be our eighth chapter. There are already about 50 members in the area.

Each chapter sets and collects its own dues and ours would do the same. The chapter would organize monthly meetings, featuring talks by local and visiting archaeologists and other heritage specialists. As with some other chapters, we could conduct archaeological excavations and laboratory analysis under the supervision of qualified licensed archaeologists, put out a newsletter, and so on.

If you are interested in joining or are already a member of the OAS and want to help start up a Peterborough Chapter, please contact me at: mtamplin@trentu.ca or heritage@ontarioarchaeology.on.ca. I hope to announce our first organizational meeting soon.

Morgan J. Tamplin, Research Fellow Trent University Archaeological Research Centre Peterborough, ON, K9J 7B8, Canada

NEWS AND NOTES

relcome to our newest 'significant milestone' achievers!

50 Year Member

Eilene Harris

25 Year Members

Dorothy Duncan Heather Henderson Scarlett E. Janusas Eva MacDonald James Montgomery Lawrence R. Parker Emil D. Petkovsek Greg Purmal Lisa Roach Valerie Sonstenes


Retracing the fur-trade trail

Timothy Kent has done it again with another major book. *A Modern-Day Voyageur Family* is the story of how Tim, his wife

Doree and their two sons, at the beginning aged only seven and five (the journey took 15 years), paddled the 3,000 mile fur-trade canoe route across the US and Canada from Montreal to Alberta, retracing the steps (paddlestrokes) of their French-Canadian ancestors, who worked the same route between ca. 1618 and 1758.

A vivid modern-day adventure story and a primer on virtually all aspects of the French fur trade, the book is hardcover, 760 pages, 36 colour photographs and maps, and is accompanied by a DVD with 370 colour photographs, narrative, and musical accompaniment.

Order from Silver Fox Enterprises,



Dr. John Steckley is here seen at the Book Launch held at Humber College Friday, November 27 for his newest publication, *Gabriel Sagard's Dictionary of Huron*, translated and edited by John Steckley, hard cover, 482 pages, ALR Supplement Series Vol. 2, ISBN 978-1-935228-02-8, Evolution Publishing, Merchantville, NJ.

The book is available at a discount at Amazon.com, and through the publisher's website, www.evolpub.com, using a credit card.

P.O. Box 176, 11504 U.S. 23 South, Ossineko, MI 49766 (\$69.95 plus \$20 shipping Canadian). Visit www.timothyjkent.com for more details and news of Tim's other related books.

Provided by Charles Garrard

Meeting of the New York State Archaeological Assoc. April 23-25

President Bill Englebrecht sends along best wishes for 2010 to all OAS members, and notes that the 94th annual meeting of the New York State Archaeological Association will be April 23-25.

Further information can be obtained from their website. The link to the Winter 2010 newsletter is:

http://nysaaweb.bfn.org/newsletter/newsletter_winter10.pdf

Canadian Subsidy Directory,

Canadian Subsidy Directory

2009 Edition, is now available, newly revised it is the most complete and affordable reference for anyone looking for financing. It is the perfect tool for new and existing businesses, individuals, foundations and associations. This publication contains more than 3500 direct and indirect financial subsidies, grants and

loans offered by government departments and agencies, foundations, associations and organizations. In this edition all programs are well described.

Canadian Subsidy Directory (All Canada, federal + provincial + foundations)

To obtain a copy please call toll free 1-866-322-3376 or local 819-322-5756, or write to: Canadian Subsidy Directory, 14-A Des Seigneurs, St-Sauveur, QC, JOR 1R0

Anishinaabemowin: Traditional Language in the Naming of Archaeological Sites

by William Arthur Allen

DEDICATION

This paper is dedicated to Elder Dr. William Commanda, Order of Canada, on the occasion of his 96th birthday, Nov. 11, 2009. Elder Commanda, who has taught me so much about traditional language, is the man who gave me my Anishinaabemowin Spirit Name and who, based on my consultations with him, has provided me with many of the names for archaeological sites registered with the Ontario Ministry of Culture.

The paper is adapted from a presentation prepared for Ontario Archaeological Society Symposium 2008, Toronto, Ontario, October 18, 2008.

Introduction:

I have a story. It is about the importance of place, the traditional naming of places, the naming of archaeological sites and the role of Aboriginal consultation in the naming of archaeological sites. The focus is on Anishinaabemowin, the traditional language of the Anishinaabeg, the Algonquian-speaking people of Algonquia, the vast territory north of the Great Lakes between the Rocky Mountains and Labrador (Allen 2004:38).

The Importance of Place:

In Aboriginal culture the naming of places is important and is undertaken with considerable thought so that the name accurately reflects the character of the land at that place. In its seminal policy entitled "An Approach to Aboriginal Cultural Landscapes," Parks Canada notes that a place name, along with its use in stories and instructional travel, is the way that knowledge of the place is passed from generation to generation. Traditional place names serve as memory 'hooks' on which to hang the cultural fabric of a narrative tradition. In this way, physical geography ordered by place names is transformed into a social landscape where culture and topography are symbolically fused. (Parks Canada und., citing Andrews and Zoe, 1997; Andrews, 1990: 4).

Article 13 of the United Nations Declaration on the Rights of Indigenous Peoples, adopted by resolution of the General Assembly on September 13, 2007, provides that Indigenous peoples have the right to revitalize their languages and to designate and retain their own names for communities, places (my emphasis) and persons (United Nations 2008). Although Canada was one of only four countries on the planet who voted against the UN resolution, that decision does not diminish the significance in Canada of place in Aboriginal culture and language.

Indeed, many Aboriginal place names survive as the legal names on Ontario's map. The words Canada, Ontario, Ottawa, Muskoka, Madawaska, Agawa, Abitibi and a host of other names reinforce this importance, even if the general population does not understand the original associations of the words.

In 2009 The Canadian Government is progressing toward passage of Bill S-237, an act for the advancement of the aboriginal languages of Canada and to recognize and respect aboriginal language rights (Canada 2009). This legislation will provide a facilitating policy environment to recoup many Aboriginal place names that, although changed to other names early during the British regime of the late 18th century, can still be found in a host of documents such as the notes of early surveyors and historians and the oral traditions of First Nations communities.

One example is the July 4, 1796 letter of Augustus Jones who provided the Anishinaabemowin names for rivers flowing to Lake Ontario (Jones 1796) but there are many others. Such records are enhanced if modern traditional speakers provide derivations of the components of words, especially where a language circle, such as the one that meets regularly at Kitigan Zibi, Quebec, thoroughly discusses the range of meanings of parts of the words, the unique meanings and idioms when certain syllables are combined in a particular way and the inferences available in related stories, songs and dance movements.

The Ontario Government, through the Ontario Geographic Names Board, has a process for assigning legal names to unnamed locations and to changing names if sufficient researched reason is provided from the public. An Aboriginal representative sits on the Board. In recent years the Board has removed offensive names from the map and has retained traditional names such as Mazinaw when overtures were made to give the place a new name (Allen 2009). Some Anishinaabemowin words have been abbreviated so we need the wisdom of fluent traditional speakers to know, for instance, that the Kashe River once

was the Kasheshebogamog (Hamilton 1879:46), that the word refers to a lake with many deep bays or that the same word has been morphed into 'Cache', pronounced 'cash', as the name of the irregularly-shaped Cache Lake in Algonquin Park. Some names have been translated with loss of the significance of the associations. Sadly some very descriptive Aboriginal names were obliterated by early surveyors and colonial administrators, a practice which still is a threat.

The Traditional Naming of Places

An example will illustrate traditional naming of places. In Anishinaabemowin the word 'mnjikang' with its locative 'ang' ending means 'the place of the barrier'. Originally the word was applied to very large landscape barriers such as points of land or escarpments which were impediments to travel. A person at present day Detroit wishing to canoe to present day Chicago could not travel in a straight line because there was a large barrier in the way, a michigang. Travel required a circuitous route north through the Straits of Mackinaw and around the barrier. The barrier name in this case has been retained with the final softly spoken 'g' removed. We all are familiar with the State of Michigan, perhaps without knowing its origin as a barrier to canoe travel.

On Manitoulin Island the great barrier is the limestone escarpment. Here the people call their community M'Chigeeng (Aboriginal Canada und.), the same word as Michigan but in the local dialect the initial 'M' is barely audible.

At Wasauksing First Nation the mapping of local features with traditional names includes Mnj'kinaakdinaak (Snake's Back), a ridge of rocks shaped like a fence (Pegahmagabow Und.)

In later times the word mnjikang and its cognates have been applied to fish fence barriers. At Couchiching Narrows, Orillia the fish fence barrier is called Mnjikaning (Allen 2008). In more eastern dialects the 'M' is pronounced as an 'N' so the fish fence was described as a Nishigan as in the 1868 Canadian legislation which prohibited Aboriginal traditional use of fishing using a nishigan or nishagan, thus relegating the Aboriginal fishers dependent on the technology to starvation, poverty and mistrust (Canada 1868, Pulla 2003:135, MacGregor et al 2009:718).

Algonquins of Barriere Lake are known by their traditional Algonquin name, Mitchikanibikok Inik (Assembly of First Nations 2000). In all cases the name, whether Michigan, M'Chigeeng, Mnjikaning, Mnj'kinaakdinaak, Nishigan, Nishagan or Mitchikanibikok, has an association with a barrier.

The Naming of Archaeological Sites

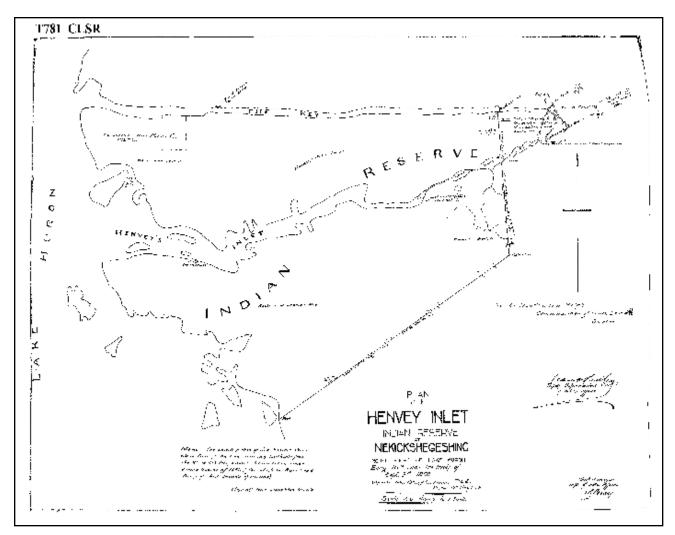
In Ontario archaeologists have the opportunity to name archaeological sites which they are registering with the Ontario Ministry of Culture. Both the site registration form and site update form have entries for 'preferred name' and 'other name' (MCL, 1995; MCL 2001). In my experience the Ministry has been very open about accepting Aboriginal names when offered on the form and has not engaged in any roadblocks where the preferred Aboriginal name is quite lengthy. The opportunity to name a site with a name that accurately reflects its history or evidence of its material culture places a large responsibility of the shoulders of archaeologists and one that potentially is quite time consuming. However, the dialogue flowing from the search for an appropriate name is often rich and revealing. Let me give some examples from my own experience.

Site BIHe-02 was named Nekickshegeshing, using the same spelling entered on the 1852 survey map of John Stoughton Dennis (Dennis 1852). The site is within Henvey Inlet First Nation territory on the Georgian Bay coast as marked by a cluster of buildings in the Dennis field notes (Dennis 1851:34). Current Chief Wayne McQuabbie, who had never been to the site, was with me along with Elder Roger Noganosh when, with the 1852 Dennis plan in hand, we located the village ruins abandoned soon after the signing of the Robinson Huron Treaty of 1850. Elder Noganosh conducted a smudge and offered a prayer at one of the features of the site.

Subsequently I appeared before a meeting of Henvey Inlet First Nation Chief and Council and asked about retention of the name Nekickshegeshing as the registered site name, distributing copies of the original map as part of the consultation. The discussion which followed resulted in extensive sharing of traditional knowledge (McQuabbie to Allen pers. comm.), the later locating of other sites within the First Nation territory and the provision of important context which Chief McQuabbie and I passed to colleagues working at BlHd-1 (Percy Currie) along the major interior canoe route between Nekickshegeshing and the French River via Nisbet Creek (Macdonald 2007).

Surveyor Dennis had interpreted the word Nekickshegeshing to mean 'Place of the Otters', but one elder indicated that the word had more components and might have the notion of 'gijig', the word for 'day' embedded in the name so that a fuller meaning would be 'Day of the Place of the Otter'. This not only was consistent with the otter clan presence within the community but also related to the traditional long distance canoe route from southern Georgian Bay to Lake Nipissing, a five day trip as recorded in the Jesuit Relations ('Thwaites 1896-1901). There were favourite stopping spots along the way during this trip and stopping to visit friends often was a priority. Knowing the day's destination at the Place of the Otter, Nekickshegeshing, might well have been referred to as the day of travel that ended there.

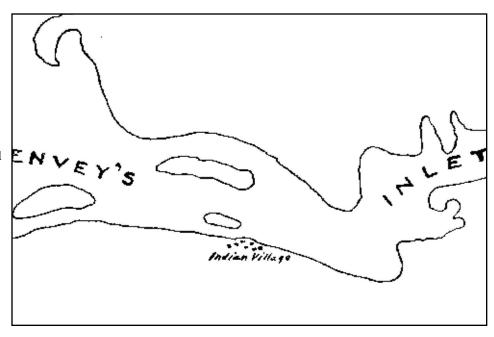
A check of other archival documents reinforced the practice of stopping at Nekickshegeshing with travelers



such as Vidal and Anderson in 1849 (Vidal and Anderson 1849). Nekickshegeshing seemed to be a highly appropriate and historically used name so the archaeological site was registered with that name with Chief McQuabbie's endorsement. Figure 1 shows the Dennis map with the Anishinaabemowin name, and Figure 2 is a closeup where the village is clearly marked.

In another region, Site BlGp-41 in Algonquin Park was named Kitchi Mikinak Assin (Great Turtle Stone) by Elder Dr. William Commanda, O.C. (Commanda 2005) after visiting the site via float plane, conducting ceremony

Figure 1: 1852 map by John Stoughton Dennis.
Figure 2: Enlargement of section of 1852 map showing placement of Indian village.



there including smoking of a traditional pipe and offering a teaching with the 600-year-old wampum belt which he brought along for the occasion.

The site, a 30-ton granite erratic perched on smaller stones, has long been known as having an Aboriginal value as a sacred site (Allen 2006:32-46; Allen 2007:82-87). It was photographed in 1897 by a Buffalo railway tycoon who was led to the spot by three men from Rama First Nation. It was photographed again and published by George Laidlaw in the 1921-22 edition of Annual Archaeological Reports for Ontario (Laidlaw 1922:83). In 1939 Ken Kidd visited the site and sketched the Turtle, including an apparently culturally applied circle of black stain in the position of the eye. Pictograph researchers from as far away as New Zealand and Australia have visited the site as well as many Elders from different Ontario and Quebec First Nations.

In 2005 and 2006 Elder Dr. Commanda went on to name several other sites that formed part of the cultural landscape which includes Kitchi Mikinak Assin. One of those sites is BlGp-16, Nij Mishomsak Niaishing (Two Grandfathers Point), named after two erratics sketched in 1971 by the William Hurley team who collected artifacts there but did not name the site.

Site CaHa-06, in a treacherous rapids within Dokis First Nation on the French River, was named Keso Point Pictograph by Thor Conway in 1981. Keso is not an Aboriginal name. Conway never visited the site but a local report was sufficient under the policy of the day to result in the registration. Grace Rajnovich published a photograph of parts of the pictograph, interpreting the motif as a lattice sign of the Midewiwin along with what she called a smear of red ochre denoting the special spirituality of the site (Rajnovich 1994:33).

After I visited the site I consulted with Elder Leonard Dokis who told of a natural feature of stones shaped like a child and a cradleboard. The Dokis people call this place Cradle Rapids as a result and now are engaged in deliberations about the proper spelling of Cradle Rapids in traditional Anishinaabemowin. Another Dokis band member described the pictograph as marking the location of growth of a wider than usual range of medicines, possibly due to the humidity from the adjacent rapids. Still another elder described the motif in the pictograph as a sacred tree, not a lattice. There are multiple values at this site and the pictograph, a sign of sorts, is only one component of those values. The dialogue about naming the pictograph is still under way but Keso Point may not be the most appropriate name. As the consultation extended into a second year an additional pictograph, previously undocumented, was located, honoured in ceremony and registered as CaHa-20 (Okikendawt).

The Role of Aboriginal Consultation

Effective dialogue with Aboriginal people proceeds in a

certain way (Allen 2008). The process is time consuming but is very rich and productive. The process is based on relationship and trust building, long before specific tasks of consultation occur. Relationship is enhanced through shared experience on the land and in ceremonies such as those conducted in sweat lodges, through listening to specific stories and wampum belt teachings and in examining together significant traditional-use natural stone features such as stone medicine lodges or medicine wheels. The spirit names given by elders reveal much about relationships and past associations within traditional culture, as when Dr. James Hector was named Natoos, a sign of esteem related to notions of The Sun or Medicine Man (Lakusta 2007:162).

Relationship also is enhanced by sharing artifacts recovered at archaeological sites and seeking First Nations perspectives about such matters as patterns in the knapping or preferred grip of the artifact. Some Métis and First Nations offer workshops on consultation processes. Participation in such programs, the 2008 OAS Symposium format included, improves archaeologists' chances of understanding Aboriginal consultation expectations.

At Site BdGu-35 at Orchard Point beside Mnjikaning Fish Weirs National Historic Site, Rama First Nations members were involved in determining the location of nearby burials, in providing a breaking the ground ceremony before archaeological survey began, in working the screen, in an on-site ceremony to honour the artifacts recovered and to remember the ancestors who left them. The Rama Culture and Research Department even made a teaching video of the archaeological work in progress and now uses the video for educational programming. Rama First Nations members were further involved in conducting an appropriate ceremony when human remains were disturbed at an adjacent property (McKim, 2009)

Underlying the entire archaeologist/First Nation relationship is the acknowledgment that traditional language contains nuances of meaning that help to understand the land and specific sites. At Kitigan Zibi First Nation questions about language are brought to a weekly Elders' Circle where nuances of language are discussed. An example is the wording in the Anishinaabemowin component of a published pictograph research poster (Brady, Allen and Decontie, 2008). Consultation often starts gently while the archaeologist and Elder are together in the field examining the broader context of an archaeological site. Substantial lead time and substantial process time are required to come to a determination about the naming of a site. Sometimes there will be differences in perspectives among different speakers of Anishinaabemowin. The naming process may be further complicated because of a site having multiple values.

The Ontario Archaeology Society has a Statement of

Ethical Principles which includes respecting the right of First Nations to play a primary role in the conduct of any Aboriginal archaeological investigation. Such consultation is not only a right, it is a prudent way to find information not available from any other source. That includes seeking out and involving Elders who have a thorough understanding of traditional language.

Consultation about naming archaeological sites with traditional names should be part of the consultation process. Archaeologists who engage Aboriginal people from the locality of the archaeological site about such naming are sure to contribute significantly to understandings about the site and its context and to enjoy the benefits of building positive relationships between Aboriginal people and themselves as well as the archaeological community. I commend such consultation and site naming to everyone in the archaeology profession.

ACKNOWLEDGMENTS

I acknowledge the wisdom of Elders Dr. William Commanda O.C., Stewart King, Wilmer Noganosh, Murray Whetung, Gloria King, Peter Decontie and members of the Kitigan Zibi Traditional Language Circle. I acknowledge all those people from times past, the Ancient Ones who were custodians of the land and the traditional language used to label specific places on the land.

REFERENCES

Aboriginal Canada

Und. M'Chigeeng First Nation. Available: http://www.aboriginalcanada.gc.ca/acp/communit y/site.nsf/en/fn181.html

Allen, William A.

- 2004. Wa-nant-gi-tche-ang: Canoe Route to Lake Huron through Southern Algonquia. *Ontario Archaeology* 73: 38-68. Ontario Archaeological Society, Toronto.
- 2006. 2005 Algonquin Park Cultural Heritage Research Report Under 2005 Grandfather Teaching Theme: Respect and Ontario Archaeology Licence A070. 94 pp. On file, Algonquin Park.
- 2007. 2006 Algonquin Park Cultural Heritage Research Report Under 2006 Grandfather Teaching Theme: Wisdom and Ontario Archaeology Licence A070.
 128 pp. On file, Algonquin Park.
- 2007. Dbaajmoowin: Dialogue with the Elders. In Samantha Weber and David Harmon, editors. In

Protected Areas in a Changing World: Proceedings of the 2007 George Wright Society Conference on Parks, Protected Areas, and Cultural Sites. Hancock, Michigan: The George Wright Society.

- 2008. What's in a Name? The Story of the Words Mnjikaning and Ramah (now Rama). Copy on file: Rama First Nation. Available: http://www.mnjikaning.ca/chiefandcouncil.asp
- 2009. Mazinaw Rock: An Open Letter to the Ontario Geographic Names Board, March, 2005. In *The Ottawa Archaeologist* 37-2, June, 2009. Available: www.ottawaoas.ca/Newsletter/June2009.pdf pages 6 to 9.

Assembly of First Nations .2000. Resolution 66/2000. Available: http://www.afn.ca/article.asp?id=2352

Baraga, F.

- 1878. A Dictionary of the Otchipwe Language
 Explained in English, Part 1 English-Otchipwe,
 Beauchemin and Valois, Montréal.
- 1880. A Dictionary of the Otchipwe Language Explained in English, Part 2. Otchipwe-English, Beauchemin and Valois, Montréal.
- Brady, Liam M., William A. Allen and Peter Decontie 2008. Anishinaabe Pictograph Research/Anishinâbe Asin-mazinâkobîhigewin/ Recherche Pictographique Anishinàbe. Produced for Kitigan Zibi Anishinàbe Cultural Education and Display Centre. Monash University, Monash, Australia.

Canada

1868. Statutes of Canada 31 Vic. c60:183.

2009. Bill S-237, An Act for the advancement of the aboriginal languages of Canada and to recognize and respect aboriginal language rights. Available: http://www2.parl.gc.ca/content/Senate/Bills/402/public/pdf/s-237_1.pdf

Commanda, William

2005. Tracing History in Algonquin Park: Ancestral Connections. In A Report on William Commanda's Work in 2005. Available: http://www.angelfire.com/ns/circleofallnations/wisdom.html

Dennis, John Stoughton

- 1851. Report, Diary & Field Notes, Survey of the Indian Reserves on Lake Huron, Field Note Book 832, Vol. 1. MU 1464, MSS Irving Papers, Box 26. Public Archives Canada, Ottawa.
- 1852. Plan of the Henvey Inlet Indian Reserve at Nekickshegeshing, North Shore of Lake Huron Being No. 2 under the Treaty of Sept.9, 1850. Signed John Stoughton Dennis P.L.S., Weston, 12th May, 1852. No T781 CLSR, Canadian Land Survey Record. Available: http://clss.nrcan.gc.ca/plansearch-rechercheplan-eng.php

Hamilton, W.E.

1879. *Muskoka and Parry Sound Districts*. H.R. Page and Co., Toronto.

Jones, Augustus

1796. Names of the Rivers, and Creeks, as they are called by the Mississaugas. Surveyor's Letters 28:103-105, Public Archives Ontario, Toronto. Reprinted with commentary In Donald B. Smith 1987:255-257, Sacred Feathers: The Reverend Peter Jones (Kahkewaquonaby) and the Mississauga Indians.

Laidlaw, George

1922. Ojibwa Myths and Tales. In *Thirty-Third Annual Archaeological Report Ontario*, pp. 83-101. The Legislative Assembly of Ontario. Toronto.

Lakusta, Ernie

2007. The Intrepid Explorer: James Hector's Explorations in the Canadian Rockies. Fifth House Ltd., Calgary.

Macdonald, Danielle

2007. Stage 2 Archaeological Assessment Township of Mowat, District of Parry Sound, Ontario. Ontario Realty Corporation Project No. D01303. Archaeological Services Inc., Toronto.

MacGregor, Rob, John M. Casselman, William A. Allen et al. 2009. Natural Heritage, Anthropogenic Impacts, and Biopolitical Issues Related to the Status and Sustainable Management of American Eel: A Retrospective Analysis and Management Perspective at the Population Level. Pages 713-739 in A.J. Haro et al editors. *Challenges for diadromous fishes in a global dynamic environment*. American Fisheries Society, Symposium 69, Bethesda, Maryland.

McKim, Colin

2009. Dig Unearths human remains – Orchard Point: Archaeological dig at site slated for condominiums. *Orillia Packet and Times*. Available: http://www.orilliapacket.com/ArticleDisplay.aspx?e=1734705

MCL

1995. Archaeological Site Record. Form 22-530 (11/95), Ontario Ministry of Culture.

2001. Archaeological Site Update. Form 22-576 (02/01), Ontario Ministry of Culture.

Parks Canada

Und. An Approach to Aboriginal Cultural Landscapes. Available: http://www.pc.gc.ca/docs/r/pca-acl/sec1/sec1e e.asp.

Pegahmagabow, Marie

Und. Waaseyaakosing (Parry Island and Surrounding Area) 'The Place Where the Land is Shining From Its Reflection of the Sacred Light', Wasauksing First Nation, Ontario.

Pulla, S.P.

2003. Frank Speck and the Moisie River Incident:
Anthropological Advocacy and the Question of
Aboriginal Fishing Rights in Québec. *Anthroplogica* 45: 129-145

Rajnovich, Grace

1994. Reading Rock Art: Interpreting The Indian Rock Paintings of the Canadian Shield. Natural Heritage/Natural History. Toronto.

Thwaites, Reuben Gold

1896-1901. *The Jesuit Relations and Allied Documents*. 73 Volumes. Burrows Bros., Cleveland.

United Nations

2008. United Nations Declaration on the Rights of Indigenous Peoples. New York. Available: http://www.un.org/esa/socdev/unpfii/en/declaration.html.

Vidal, G. and T.G. Anderson

1849. Report of Commissioners G. Vidal and T.G. Anderson, 1849. Public Record Office (PRO), London, Treasury Papers. PRO, London, Colonial Office Papers, Series 42, Original Correspondence available at NAC, on microfilm and also as MG 11 (Q Series). Toronto Public Library, Baldwin Room, T.G. Anderson Papers, Box One. Record Available: http://www.collectionscanada.gc.ca/webarchives/search/index-e.html

EXCITING NEW C¹⁴ DATES FROM CAMP KITCHIKEWANA, GEORGIAN BAY ISLANDS NATIONAL PARK OF CANADA

Brian D. Ross Senior Archaeologist National Parks and Native Sites Parks Canada – Ontario Service Centre

Parks Canada's National Parks and Native Sites team, from the Ontario Service Centre, have been mitigating the affects of the YMCA's Camp Kitchikewana on significant buried cultural resources since 1989. The camp is located on Beausoleil Island in Georgian Bay Islands National Park and occupies ~6.5 ha.

The primary objective of the archaeological work at the camp has been to salvage those cultural resources threatened by the development and operation of the summer residential facility. Over the years, work has focused on salvaging material from the camp's new septic bed, volleyball court, mess hall entrance, basketball court, main entry ramp, and tetherball court. A total of 631 square metres (or just under 1% of the camp's area) has been investigated. With evidence extending from the Middle Archaic to the early 20th century Boys Brigade (a fore-runner of the YMCA), this work has revealed two major occupations beneath the present camp: a mid-19th Ojibway reserve village and a ca. 400 BC – AD 1400 Middle to Late Woodland campsite.

Each field season has brought new and exciting discoveries, including a 17th century Jesuit ring (1990), a Uren/Middleport pipe (1993), a 19th century Moravian effigy pipe (2007), and, this year, charred corn kernels and beans. Samples of this floral material were sent to Keck Carbon Cycle AMS Facility at the University of California, Irvine, for carbon dating.

Over the years, a number of samples have been collected and sent off for dating, almost all consisting of burnt wood from various hearth and pit features. Two exceptions to this were discovered in 1990. Both of these samples were burnt acorns from two separate

roasting/processing pits. One sample was dated to "cal A.D. 1360-1480" (S-3265) and the other, to "cal A.D. 1430-1610" (S-3266)1.

In total, four carbonized beans and two carbonized corn kernels were found this past summer in two different excavation units, ~ 4.5 m apart. All of these specimens came from excellent contexts.

One sample of both charred corn and bean came from an undisturbed, multi-featured, precontact occupation layer between 26 and 35 cm below ground surface. This layer produced a concentration of fire cracked rock and calcined bone (thought to be the remains of a boiling or rendering pit); a rather large, organic rich, basin-shaped pit; and a dense concentration of Huronia pebble chert debitage, likely from an in situ lithic reduction activity. Other artifacts found in association included numerous sherds from a single cord-wrapped stick decorated ceramic vessel and a single plain rim sherd that may be castellated. The carbon sample from this area was dated to "cal A.D. 1305-1335" (UCIAMS-68297)2.

A separate C¹⁴ date came from an apparent hearth feature that also contained charred beans and corn. However, in this instance, it was decided not to use the specimens themselves for dating; but, instead, a chunk of carbonized wood found in direct association was submitted. This time, the date came back as A.D. 1350 – 1380 (UCIAMS-68313)3.

The 2009 sample dates can be seen as falling within the parameters of the Middle Ontario Iroquoian stage (Dodd et. al. 1990:321-359). Indeed, some may wish to argue that the first sample comes from an Uren substage context; while the other comes from a Middleport substage context. Dodd et. al. date Uren to ca. A.D. 1280-1330 and Middleport to ca. A.D.1330-1400 (Dodd et. al. 1990:356-359).

From the staggering amount of ceramics recovered at Kitchi, it would appear as though the site served as an important hub of pottery types, styles and motifs from all over Ontario. As such, the presence of corn and

bean at Kitchi, in the 14th century, does not necessarily indicate the growing of these crops in situ. Trade may be the more likely explanation for their presence here.

It must be kept in mind, however, that Beausoleil Island is a transitional ecosystem with the Canadian shield/boreal forest at the north end of the island and hardwood forests on extensive sand plains to the south, and that the Anishnaabe were able to grow corn on Beausoleil in the 19th century.

Because our assemblage of carbonized samples was so small, we had to make a decision as to what to do first: send a sample out for species identification or for ${\rm C}^{14}$ dating? We chose the latter, so we do not yet know what species of corn we have.

REFERENCES

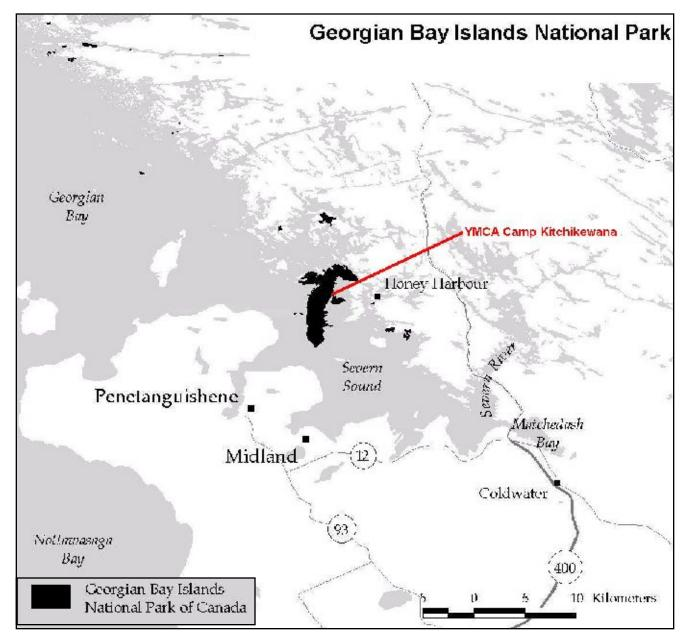
Dodd, Christine F., Dana R. Poulton, Paul Lennox, David G. Smith & Gary A. Warrick

1990. The Middle Ontario Iroquoian Stage. In *The Archaeology of Southern Ontario to A.D. 1650*, edited by C.J. Ellis and N. Ferris, pp.321-359. Occasional Publication 5. London Chapter, Ontario Archaeological Society, London.

Stuiver and Kra (eds.)

1986 *Radiocarbon* 28(2b): 805-1003; OxCal v2.18 r:4 sd:12prb[chron] (1.)

Stuiver and Pollach 1977 *Radiocarbon*, v.19, p.355 (2. and 3.)



A DUTCH CLAY SMOKING PIPE FROM CAMP KITCHIKEWANA, GEORGIAN BAY ISLANDS NATIONAL PARK OF CANADA

Stacey Taylor and Brian D. Ross National Parks and Native Sites Terrestrial Archaeology Parks Canada - Ontario Service Centre

pipe stem fragment recovered from archaeological investigations at Camp Kitchikewana, Beausoleil Island, Georgian Bay Islands National Park of Canada, in 2008, proved to be a very exciting find. The pipe, described below, was identified and dated by the distinctive 'fleur-de-lis' decorative pattern on its stem.

The broken white clay smoking pipe stem fragment (Figure 1) measures 2 cm long by 1 cm wide. One end is decorated with a 1 mm wide rouletted band (a 'roulette' is a small instrument, often a revolving toothed wheel, used to produce a series of dotted lines or perforations). Below this band are four fleur-de-lis arranged in a diamond pattern, measuring $\sim 10~\text{x}~12~\text{mm}$. This pattern is called a 'four-on-diamond' (McCashion 1979:65 & 76-77).

The opposite end of the pipe stem has been partially cut through (perhaps at another roulette band), then snapped off. There is also some exfoliation from the pressure of this snapping. Possible teeth marks are also present on the underside of the stem, closest to the cut/snapped end, likely caused by being clenched between the teeth of the smoker. Although this artifact is only a stem fragment, it bares close similarities to a 'Dutch tulip' bowl type, as shown in McCashion (1979:84, Plate 7). Similar pipes have been found on Mohawk and Oneida sites from New York State, dating to ca.1630-1650 (McCashion 1979:65), and at the Martin's Hundred site in Virginia, ca. 1620-1645 (Noël Hume 1979:19); all are considered to be of Dutch manufacture.

Tobacco was introduced to Europe from the New World in the mid-1500s (Oswald 1975:3). Although the Natives smoked tobacco in clay pipes, Europeans first took it as a medicine, generally in the form of snuff, using a ladle-like tool (Oswald 1975:3). Soon, the Europeans started to copy the Native pipe design, described as "a cane and earthen cup in the end" (Oswald 1975:4). By the end of the 16th century, pipe smoking was common throughout industrialized Europe (Bradley 2000:104).

In North America, the Dutch were quick to develop a

flourishing trade in tobacco pipes with the Natives from their Dutch West India Company posts at Fort Orange



Figure1: Dutch clay pipe stem with stamped pattern. Photo by Parks Canada

(present day Albany, New York State) and Fort Amsterdam (on Manhattan Island), built in 1624 and 1626 respectively (McCashion 1979:67). The Dutch successfully dominated the pipe trade north of Virginia until ca. 1700 (McCashion 1979:69).

European manufactured pipes are a common find at the Camp Kitchikewana site. Generally, these pipes date from the mid-1800s to the early 1900s and are from either Scottish or Montreal pipe makers. So, not only is the four-on-diamond pipe stem the oldest historic pipe from Kitchi, it is also the only confirmed Dutch artifact.

The date of the Dutch pipe (ca. 1630-1650) is also significant in that it matches the time frame of Sainte-Marie among the Hurons (1639-1649). As Bradley (2000:118) notes, until the French developed their own industry in the 1850's, Dutch pipes appear on sites associated with French settlement.

As such, this pipe stem joins a growing assemblage of artifacts from Camp Kitchi that dates to the early 17th century; likely arrived on site via the Jesuit mission at Ste. Marie; and includes a copper kettle lug (Teal et. al. 2009:15-16), two French trade axes (Mortimer 2006:88-89), and a brass Christianization ring (Ross & D'Annibale 1994:5).

REFERENCES

Bradley, Charles S.

2000 Smoking Pipes for the Archaeologist. In *Studies in Material Culture Research*, pp 104-133.

McCashion, John H.

1979 A Preliminary Chronology and Discussion of Seventeenth and Early Eighteenth Century Clay Tobacco Pipes from New York State Sites. In *The Archaeology of the Clay Tobacco Pipe II. The* *United States*, edited by P.J. Davey, pp. 63-149. British Archaeological Reports, International Series 60, Oxford.

Mortimer, Benjamin J.

2006 A Legacy in the Sand: 2000 to 2003 Archaeological Investigations at the YMCA's Camp Kitchikewana Mess Hall, Beausoleil Island, Georgian Bay Islands National Park of Canada. Manuscript on file. Parks Canada, Cornwall.

Noël Hume, Audrey

1979 Clay Tobacco Pipes Excavated at Martin's Hundred, Virginia, 1976-1978. In *The Archaeology of the Clay Tobacco Pipe II. The United States*, edited by P.J. Davey, pp. 3-61. British Archaeological Reports, International Series 60, Oxford.

Oswald, Adrian

1975 *Clay Pipes for the Archaeologist.* British Archaeological Reports 14, Oxford.

Ross, Brian D. and Cesare D'Annibale

1994 Recent Investigations at Camp Kitchikewana: A Multi-component Site in Georgian Bay Islands National Park. Paper presented to the 27th Annual Meeting of the Canadian Archaeological Association: Edmonton, Alberta, May 4-8, 1994.

Teal, Michael, Ben Mortimer, Stacey Taylor and Brian Ross 2009 Archaeological Excavation of the YMCA Camp Kitchikewana Basketball Court, Beausoleil Island, Georgian Bay Islands National Park of Canada. Manuscript on file. Parks Canada, Cornwall.

2010 Archaeological Field Schools IN ONTARIO AND ABROAD

Field Schools in Ontario

Wilfrid Laurier University
Ruthven Park/Indiana Field School
http://www.wlu.ca/page.php?grp_id=
296&p=3089

Dates: May 18 to June 25 Location: 3 km north of Cayuga on the Grand River (about 90 km from Wilfrid Laurier University) Contact: Dr. John Triggs jtriggs@wlu.ca

Trent University

Ontario Field School

http://www.trentu.ca/anthropology/ontario.php

The 2010 Ontario Field School provides a focused and intensive introduction to archaeological field methods, from Stage Two (field survey) to Stage Three and Four (excavation). Our fieldwork is supported by digital survey methods, GIS, and digital cartography, which provides participants with learning opportunities in GIS and Total Station survey.

We will be working in the vicinity of Trent University, and mainly, but not exclusively, concentrating our activities on the excavation of a mid-19th Century pioneer settlement and the settlement patterns associated with the nearby historically-known village and neighbouring farmlands.

The program runs for six weeks, between Monday to Friday, 8 a.m. to 4 p.m. This is a non-residential field school, although summer accommodation is available on the Trent University campus.

Contact: Dr. James Conolly jamesconolly@trentu.ca

<u>McMaster University</u>

Ontario Field School

http://www.socsci.mcmaster.ca/anthro/index.cfm

The field school offered by the Department of Anthropology will be located in the Hamilton area this summer, exact location TBA. Excavations in previous years have investigated Princess Point components of Cootes Paradise.

Contact: Dr. Scott Martin swmart@mcmaster.ca

Toronto and Region Conservation Authority (TRCA)

Boyd Archaeological Field School http://www.boydfieldschool.org

Over a three week period, students develop and master interdisciplinary knowledge and skills through the exploration of Aboriginal and Euro-Canadian histories. The course includes lectures and hands-on work at an archaeological site under the instruction of certified teachers and archaeologists.

This field school is operated in partnership with the York Region Board of Education and students will earn a Grade 12 Interdisciplinary Studies Credit.

Course dates: Sunday August 1 to Saturday August 21

Contact: Cathy Crinnion ccrinnion@trca.on.ca

Field Schools Abroad

Trent University

Belize Field School

http://www.trentu.ca/anthropology/belize.php

The Social Archaeology Research Program (SARP) is a long term project focused on the investigation of ancient Maya sociopolitical interaction. In particular, we are interested in examining the following questions: Why were ancient Maya polities so unstable? How did centers of different hierarchal rank interact with each other? How were ancient polities integrated? How were Maya royal courts organized? What caused the famous 'Maya Collapse'? Twelve years of research at Minanha has answered



Students at Boyd Archaeological Field School

many questions, but there is much more to learn. Only 20 spaces available.

Application Deadline: April 1st, 2010 (Applications will be evaluated beginning February 1st, 2010, so apply early)

Contact: Dr. Gyles Iannone giannone@trentu.ca

Wilfrid Laurier University

Wadi ath-Thamad project, Canadian archaeological dig in Jordan

http://www.wlu.ca/page.php?grp_id= 296&p=3083

Excavation of the Iron Age town and Nabataean buildings at Khirbat al-Mudayana; Regional survey of the Wadi ath-Thamad area; documentation of ancient cemeteries.

June 18 – August 1, 2010 Contact: Dr. P.M. M. Daviau mdaviau@wlu.ca

<u>University of Toronto</u> The Rudabánya Field School

http://www.chass.utoronto.ca/anthropology/Faculty/Begun/main.htm

Rudabánya is a world famous locality located in north central Hungary with one of the richest collections of fossil primates from the late Miocene period. Especially noteworthy at Rudabánya is Rudapithecus, a fossil ape that figures prominently in debates about great ape evolution and human origins.

The University of Toronto and the Geological Institute of Hungary are collaborating to excavate Rudabánya to learn more about Rudapithecus and the environment in which it lived. As part of this project, the Rudabánya Palaeoanthropological Field School offers students the opportunity to experience firsthand the multidisciplinary approach of human origins research.

Contact: Dr. David Begun begun@chass.utoronto.ca

The Irish Archaeological Field School (IAFS)

The 2010 research programme will focus on archaeological excavations at Bective Abbey, Rath Maeve on the Hill of Tara, and Rossnaree, Newgrange, Co. Meath, Ireland.

The programme will run over a 12 week period from the June 7 to August 27. The application deadline is May 15, 2010.

Students / participants can elect to earn three to six academic credits (three credits for a minimum of two weeks participation or six credits for four weeks participation). Transfer of credit to a student's home institution must be arranged between the student and his/her home institution.

Contact: www/iafs.ie/contact us/ or email info@iafs.ie.



The

Ontario Archaeological Society

Inc.

PO Box 62066 Victoria Terrace Post Office Toronto, Ontario M4A 2W1 (416) 406-5959

oasociety@ontarioarchaeology.on.ca www.ontarioarchaeology.on.ca

Membership

(Canadian \$. Second figure includes a subscription to *Ontario Archaeology*)
Individual 34 / 46
Family 38 / 50
Student 23 / 32
Institution / Corporate 60
Life 750

Arch Notes submissions

Contributor deadlines:

January 15

March 15

May 15

July 15

September 15

November 15

Send articles to:

aneditor@ontarioarchaeology.on.ca

01

Arch Notes editor
PO Box 62066
Victoria Terrace Post Office
Toronto, Ontario M4A 2W1

Hamilton chapter

President: Gary Warrick Vice President: Jacqueline Fisher Treasurer: Ruth MacDougal The Heights Editor: James Bandow E-mail: hamiltonOAS@hwcn.org Web: www.hwcn.org/link/hcoas

Mail: Laurier Brantford, 73 George St. Brantford, ON N3T 2Y3
Phone: (866) 243-7028

Meetings: Fieldcote Museum, 64 Sulphur Springs Road, Ancaster, dates TBA Membership: Individual \$11, Family \$28

Huronia chapter

President: John Raynor
Vice President: Ann MacKinnon
Secretary/Treasurer: Michael Henry
Mail: P.O. Box 82, Station Main, Midland, ON L4R 4P4
Meetings: 2nd Thursday of every month Sept. to May at
The Huronia Museum, 549 Little Lake Park Rd., Midland, ON
Membership: Individual \$15, Family \$18

London chapter

President: Nancy VanSas Vice President: Darcy Fallon Treasurer: Chris Ellis Secretary: Chris Dalton Director: Lindsay Foreman

KEWA Editors: Christine Dodd, Chris Ellis & Arthur Figura

Web: www.ssc.uwo.ca/assoc/oas

Mail: Museum of Ontario Archaeology, 1600 Attawandaron Rd.,

London, ON N6G 3M6

Phone: (519) 473-1360 Fax (519) 473-1363 Meetings: 8 pm on 2nd Thursday of the month except May–August; at MOA

Membership: Individual/Family \$18, Student, \$15, Institutional \$21

Ottawa chapter

President: Glenna Roberts
Vice President: André Miller
Secretary: Libby Imrie
Treasurer: Bill MacLennan
Director of Public Archaeology: Rory Mackay

Director at large: Stacey Girling-Christie

Ottawa Archaeologist Editor: Marion Clark

Web master: Yvon Riendeau Web: www.ottawaoas.ca

Email address: contact@ottawaoas.ca

Mail: PO Box 4939, Station E, Ottawa ON K1S 5J1 of the month from Sept. to May: usually at Routhier

Meetings: Every 2nd Thursday of the month from Sept. to May; usually at Routhier Community Centre, 172 Guigues Street, Ottawa (in the Byward Market) Membership: Individual \$20, Family \$25, Student \$12

Thunder Bay

chapter

President: Clarence Surette Vice-President: Bill Ross Secretary/Treasurer: Jennifer Surette Director: Frances Duke E-mail: clsurett@lakeheadu.ca

http://anthropology.lakeheadu.ca/?display=page&pageid=80
Meetings: 7 pm on the last Friday of the month
in Room BB0017, Braun Building, Lakehead University
Membership: \$5

Toronto chapter

President: Sylvia Teaves
Vice President: Janice Teichroeb
Treasurer: Norma Knowlton
Secretary: Annie Gould
PROFILE Editor: Mima Kapches
Web: http://tinyurl.com/ebpfj

Meetings: 7:30 pm on the 3rd Wednesday of the month, except June–August in U of T Anthropology Building, Room 246, 19 Russell St.

Membership: Individual \$12, Family \$14

Windsor chapter

President: Katherine Graham
Past president: Rosemarie Denunzio
Secretary: Barbara Johnson
Treasurer: Bob Drago
Web: http://ca.geocities.com/windsoroas
Contact: windsoroas@yahoo.ca
Membership: Individual \$15, Family \$20, Students \$5